

MICHIGAN DEPARTMENT OF ENVIRONMENT, GREAT LAKES, AND ENERGY

Introduction to the New Digital Joint Permit Application in MiWaters

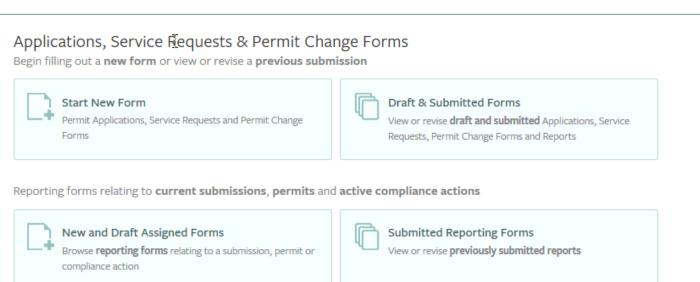
<u>www.Michigan.gov/jointpermit</u>

https://miwaters.deq.state.mi.us/miwaters/external/home

Selecting the Correct Application Form when Starting an Application

Although this process hasn't changed recently, it's included here as part of the process for completing an application.

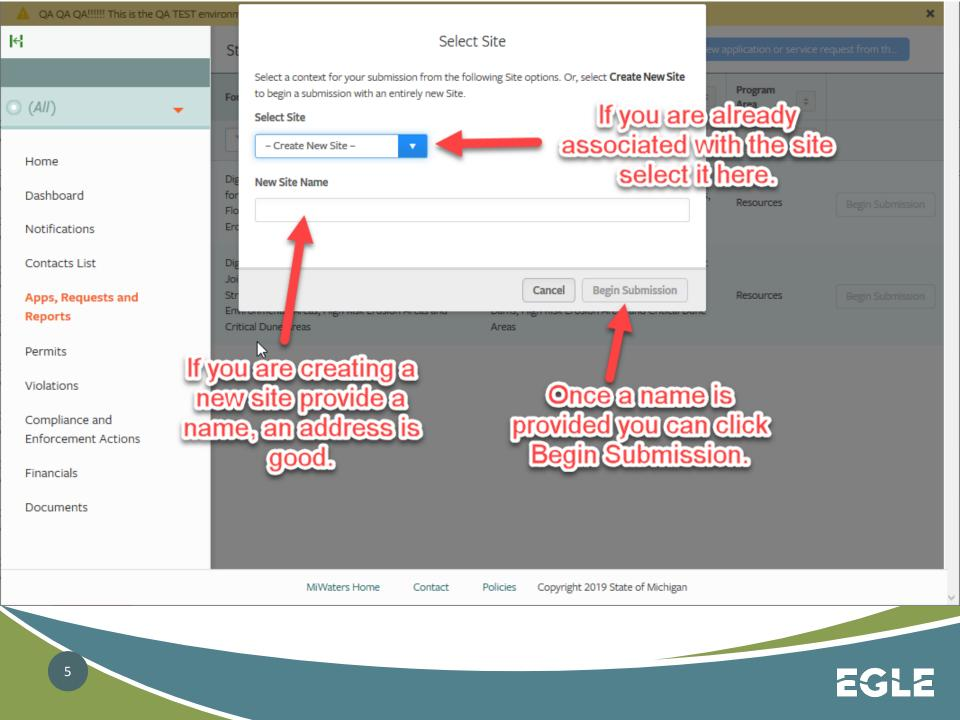
Forms





DE MiWaters	Water Res	sources Information and Forms QA			
🛕 QA QA QA!!!! This is the	QA (AKA UA	r) Testing environment. Do not do any real work here. Last data refresh (
K		Forms	Select New Fo	orm Category	
			Please choose fro	om the following:	
🔾 (All)	.	Applications, Service Requests & Perr Begin filling out a new form or view or revise a prev	Permit Change Forms	All Other Forms	
Home Dashboard Notifications Contacts List Apps, Requests and Reports Permits Violations		Start New Form Permit Applications, Service Requests and Permit Cleroms Reporting forms relating to current submissions, per New and Draft Assigned Forms Browse reporting forms relating to a submission, per compliance action	Submitted Reporting	Forms	
Compliance and Enforcement Actions Financials Documents		- Click o - Click o - The "S - Click o	d in, navigate to sele n "Apps, Request ar n "Start New Form" elect New Form Cat n "All Other Forms" ation forms	, tegory" will pop up	

Start a New Form View All Apps, Requests and Reports Find and submit a new application or service reque			lication or service request from this		
⊙ (All) –	Form Name	Form Description	Program Area ÷		
Home	× Adf 🔪		(AII)		
Home	Digital MDEQ/USACE Joint Permit Application (JPA) for	Joint Permit Application For Work in Inland Lakes			
Dashboard	Inland Lakes and Streams, Great Lakes, Wetlands,	and Streams, Great Lakes, Wetlands, Floodplains,	Resources Begin Submission		
Notifications	Floodplains, Dams, Environmental Areas, High Risk Dams, High Risk Erosion Areas and Critical Dune Erosion Areas and Critical Dune Areas Areas		Legin submission		
Contacts List	Digital Public Transportation Projects MDEQ/USACE Joint Permit Application (JPL) for Inland Lakes and	Joint Permit Application for work done by Public Transportation Agencies in Inland Lakes and			
Apps, Requests and Reports	Streams, Great Lakes, Wetlands, Floodplains, Dams, Environmental Areas, High Risk Prosion Areas and Critical Dune Areas	Streams, Great Lakes, Wetlands, Floodplains, Dams, High Risk Erosion Areas and Critical Dune Areas	Resources Begin Submission		
Permits					
Violations	Le den Come Norse et me « (IDA"	in the filter have			
Compliance and					
Financials - U	Jse "MDEQ/USACE Joint Permit Application (JPA) for Inland Lakes and				
Documents	Streams, Great Lakes, Wetlands, Floodplains, Dams, Environmental Areas, High Risk Erosion Areas and Critical Dunes" for non-transportation projects Click on "Begin Submission" at the far right of the screen				
	MiWaters Home Contact	Policies Copyright 2019 State of Michigan			



INSTRUCTIONS

This form is the Joint Permit Application developed to facilitate the state and federal permit application review process administered by the Michigan Department of Environmental Quality (DEQ) for activities at the land and water interface. In some cases, a federal permit from the U.S. Army Corps of Engineers (USACE) will also be required; this happens when the project involves Section 10 waters (click here for more information). If a federal permit is required, the DEQ will send a copy of this permit application to the Detroit District Office, USACE, for processing at the federal level. No additional application is required. If you have any questions about the permitting process you can contact the WRD by phone or fax at the addresses found on www.michigan.gov/jointpermit, or email at DEQ-WRD-jointpermit@michigan.gov.

The form you are about to work through asks questions and includes sections based on your project specifics. As you fill out the form, the project details you identify will dictate which questions get asked. New sections and questions will appear based on your previous answers. Therefore, before you start this form it is important to know all the specific activities proposed for your project, including types, locations, and dimensions. **Read all instructions carefully and use the help tips and links provided before answering questions.** Help tips can be located by hovering over the top right corner of many questions. Help tips will often include links to other resources that will help answer the question accurately. Thorough instructions on the setup of the form are at the beginning of the form. It is recommended to print out the instructions for reference while filling out the form.

Most questions that appear on this form are required and the system will not allow submittal with incomplete required questions. The system will identify any incorrectly completed or missing answers at the right of the form in red before submittal. Any required question must be answered, or attachments uploaded, for the system to submit the form. You may save the form and return to it later prior to submittal. If modifications to the application are required after submittal, you may make additional uploads to the file in MiWaters.

Begin Form Entry

FREQUENTLY ASKED QUESTIONS

What is the purpose of the Joint Permit Application?

1 How do I complete the Joint Permit Application?

CONTACT INFORMATION

Billing Address

DEQ-Cashiers Office-WRD 425 W. Ottawa Street Lansing, Michigan 48933

Home Address

DEQ-WRD 425 Ottawa Street Lansing, MI 48933

CONTACTS

MDEQ Environmental Assistance Center : 800-662-9278 Environmental Assistance Center : deqassist@michigan.gov MiWaters Assistance : DEQ-WRD-MiWaters@michigan.gov

ADDITIONAL LINKS

MDEQ Joint Permit Help and Information

- This is what the form starting point will look like. A few key things on the page are:
 - Frequently asked questions on top right
 - Contacts for assistance on lower right side
 - Instructions on application overview and how questions/section are created

- IT IS EXTREMELY IMPORTANT TO READ INSTUCTIONS
 - Yes, there are a lot of instructions, but they are meant to help complete the application
 - Recommended to download them and have a copy available
 - "Resource and Activity Type" Section
 - This section will help determine what sections of the application will need to be completed
 - Be sure to select all impact activities (Dock, Fill, Dredging) and impact locations (Wetland, Inland Lake, Great Lake)
 - To complete the application, make sure to have all documents and information saved to your computer prior to starting. If you find you do not have something required you will be able to save the draft of your application and come back and finish it later. (An application review does not start until it is submitted.)
 - Site plans
 - Authorizations Letters
 - Cross section
 - Other pertinent information or data.
 - If a section or activity is not shown:
 - Select "None of the Above" and move on OR;
 - Select "Other" and describe/indicate what is occurring or being used

Contact Information

Processing Info

Project Location

Background Information

Permit Application

Category and Public

Notice Information

Project Description

Navigation

Resource and Activity Type

Upload of Proposed Site Plans

Fees

Review

Certify & Submit

labels should correspond with labels entered in the form for each activity selected. The application will not be complete without the proper site plans. If drawings are not received with all required dimensions and resources identified, then the Department will send a correction request and your application processing will be delayed. However, please limit drawings, plans, and narratives submitted to the items necessary for permit review. For example, entire bid package documents and CAD drawings are often not helpful for permit review and may cause delays from wading through extraneous information. Plans, profiles and cross sections specific to the resource impacts are the most helpful.

Review:

This section allows you to see the entire form with the answers you entered. Please review for accuracy prior to hitting the submit button. A print option is provided on this screen (print to PDF is recommended). Once the application is submitted you may not make changes to it until the application has been assigned to a staff person.

Certify & Submit:

This is the final section of the application form. The "Submit Form" button selection certifies that all information in the application is true and accurate and that you have the authority to apply for the permit as indicated. This application will become part of public record.

We recommend that you have the above information ready prior to starting this application. You will be able to save in-progress applications and come back later, but all required uploads and questions are necessary before the system will allow submittal of the application. Some sections of this application form load faster than others depending on the complexity of the questions. Thanks for your patience while you work through the application. For assistance with this form visit: https://www.michigan.gov/jointpermit

Click here for additional information on maps, drawings, and other attachment

Move to the next section

NEXT SECTION Contact Information Fee Computed at Last saved 9 minutes ago

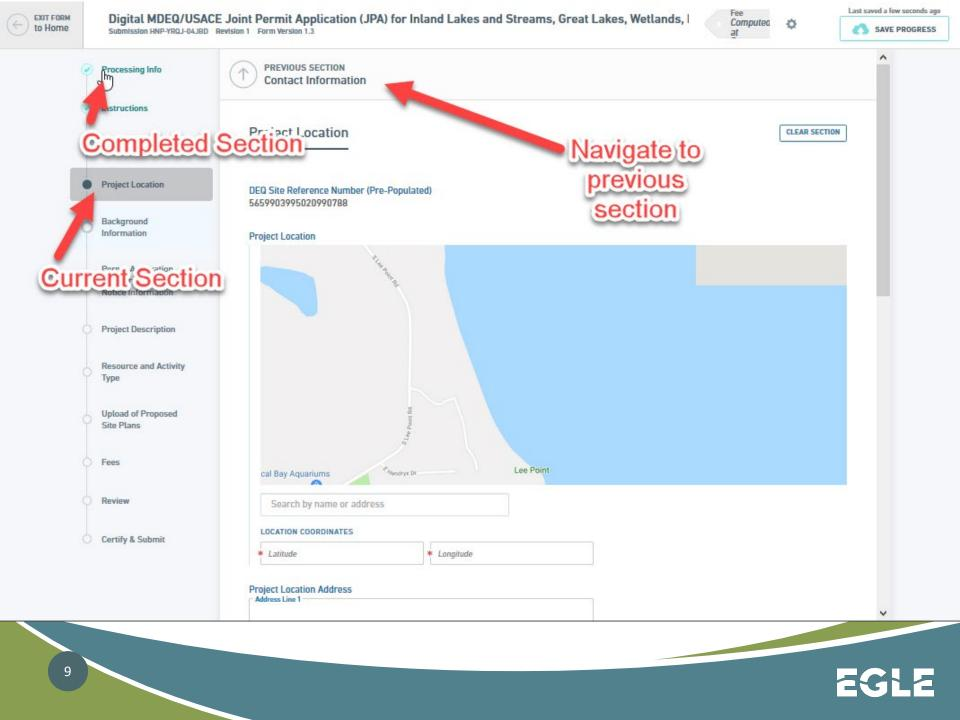
Ö

SAVE PROGRESS

Δ

~





```
Last saved a few seconds ago
                                                                                                                                                               Fee
                 Digital MDEQ/USACE Joint Permit Application (JPA) for Inland Lakes and Streams, Great Lakes, Wetlands, I
EXIT FORM
                                                                                                                                                               Computed
                                                                                                                                                                            ÷
to Home
                                                                                                                                                                                                 SAVE PROGRESS
                 Submission HNP-YRQJ-04JBD Revision 1 Form Version 1.3
                                                                                                                                                               at
                                                                                                                                                                                                  ~
               Processing Info
  2
                                                 Background Information
                                                                                                                                                                            CLEAR SECTION
               Instructions
                                                 Has the DEQ and/or United States Army Corps of Engineers (USACE) conducted a
               Contact Information
                                                 pre-application mee This section
                                                 Has the DEQ completed a Wettar<sup>2</sup> 'Jentwication <sup>P</sup> ogram (WIP) assessment for this site?
QUESTIONS that
               Project Location
               Background
               Information
                                                                are incomplete.
                                                                                                                             -
               Permit Application
               Category and Public
                                                      Environmental Areas are coastal wetlands on the shorelines of the Great Lakes. Enter this
               Notice Information
                                                      number only if a designated Environmental Area is in the proposed project area.
                                                      Environmental Areas are designated locations along the Great Lakes shoreline. If you don't
               Project Description
                                                      know whether there is an environmental area within the project area, leave blank. Additional
                                                      information on Environmental Areas can be found by clicking the following link:
               Resource and Activity
               Type
                                                      Click Here for Link
               Upload of Proposed
               Site Plans
               Fees
                                                 Environmental Area Number (if known):
               Review
                                                 Has the United States Army Corps of Engineers (USACE) completed either an
                                                 approved or preliminary jurisdictional determination for this site?
               Certify & Submit
                                                                                                                             *
                                                 Were any regulated activities previously completed on this site under a DEQ and/or
                                                 USACE permit?
```

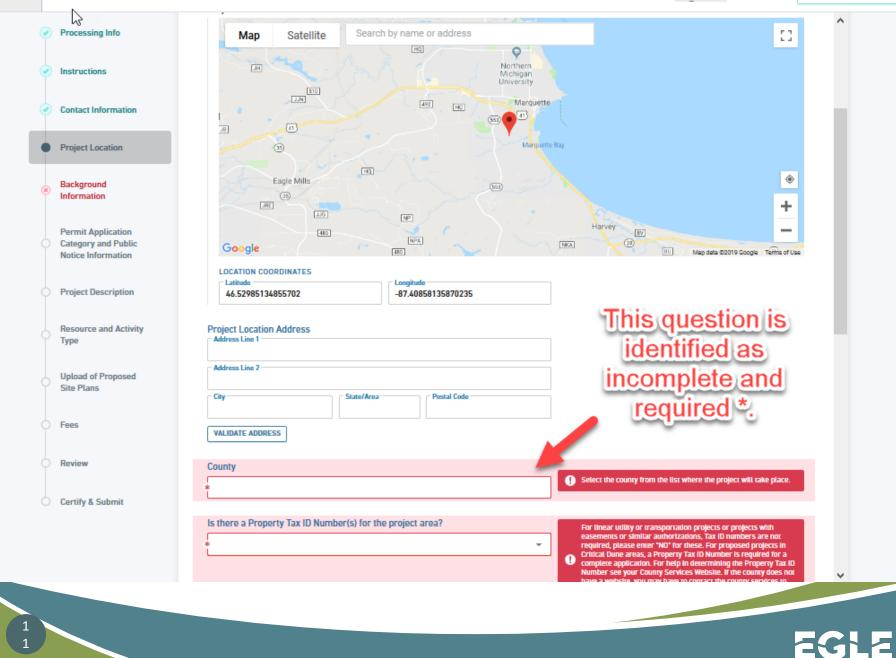
EXIT FORM to Home Digital MDEQ/USACE Joint Permit Application (JPA) for Inland Lakes and Streams, Great Lakes, Wetlands, I Submission HNP-YRQJ-04JBD Revision 1 Form Version 1.3

Computed Ö

Fee

at

Last saved 3 minutes ago SAVE PROGRESS



EXIT FORM to Home

Digital MDEQ/USACE Joint Permit Application (JPA) for Inland Lakes and Streams, Great Lakes, Wetlands, | Submission HNP-YRQJ-04JBD Revision 1 Form Version 1.3

 Processin Instruction Contact In Project Lo 	formation Permit Ap General Permi	corner of the question box an "" will show information on what question is requesting	nation urces involved. potice, are often subject to lower :			
 Backgrour Information Permit Ap Category a Notice Info 	nd DEQ Gener On DEQ Minor plication and Public Unsure	 Indicate the type of permit being applied for. DEQ Gene DEQ Minor DEQ Indivi Unsure Please select General Permit Category or Minor Permit Category only if you are applying for the project under that category and you expect to meet an existing category. You will be required to identify all categories under which you are applying. Otherwise, select Individual Permit or Unsure. Selecting the proper category will help with efficiently reviewing your application. Please note that selecting Unsure may require additional fees and result in a delay in application processing.				
Project De Resource Type Upload of Site Plans	and Activity Proposed	t Categories				
1 2	Minor Project C	Categories	EGLE			

Conditional or Smart Logic is integrated throughout the application.

Conditional logic allows us to ask the questions specific to your proposed project type. The answer to one question can add a single question, a group of questions, or a new section of questions to the application.



					Home	About	Contact	MI.gov Home
DEQ	MiWaters V	Vater Resources Information and Forms						?
		ernal Testing of JPA Newest Version ⑦ mission HNM-3YF9-9DFC6 Revision 1 Form Version 1.9	Calculated Fee Computed at Payment	\$				aved 2 minutes ago
	Processing Info	PREVIOUS SECTION Instructions						Î
•	Instructions Contact Informatio	Contact Information		o fill contact inform vious submissions,			CLEAR SI	ECTION
۲	Project Location	Applicant Information		n the selected site			button v re sectio	will clear n, to
۲	Background Information	First Name ExternalTestBrian	ExternalTestMarshall Last Name ExternalTestMarshall	~			all new icant <mark>_</mark>	
	Permit Application Category and Publ Notice Information	ic Organization Name						
*	Project Description	* Phone Type	✓ Phone Number		Phone can't be blank Phone type can't be blank			
۲	Resource and Activ Type	vity Email marshallb6@TESTmi.gov						
∢	Site Plans							
	Fees	Address Line 2	MI Postal Code 49735		complete the an	ISWEI		

EGLE

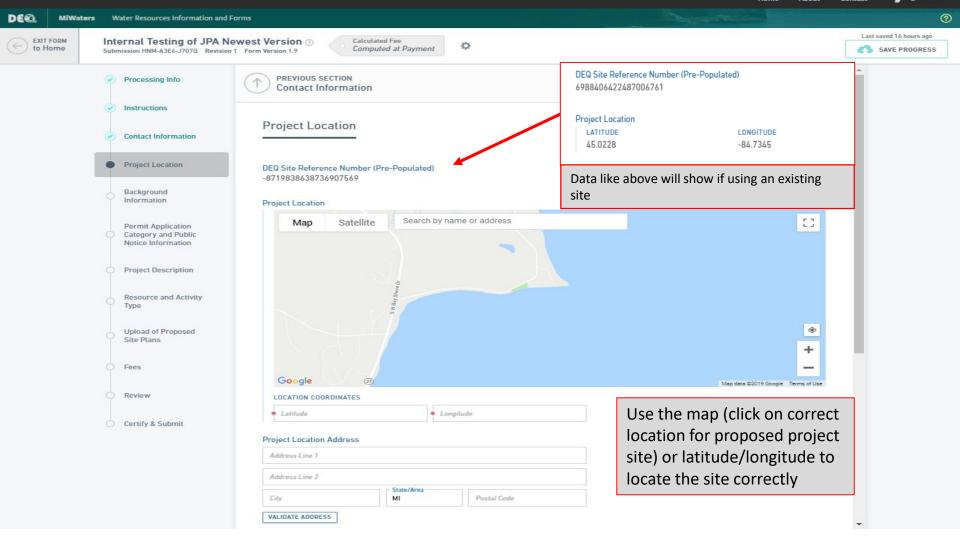
				Home About	Contact SMI.gov Home
DEQ	MiWaters Water Resour	ces Information and Forms			?
			Calculated Fee Computed at Payment	This is an example of Conditional	Last saved a few seconds ago SAVE PROGRESS
•	Instructions	* Address Line 1 Address Line 2		or Smart Logic	4
•	Contact Information	City State/Ar VALIDATE ADDRESS	ea * Postal Code	If question is answere "yes", it will generate	a
۲	Project Location	VALIDATE ADDRESS		additional contact information to be add	ed
۲	Background Information	Is the Property Owner different from the Ap	oplicant?	and require authoriza letters to be uploaded	tion
۲	Permit Application Category and Public Notice Information	Has the applicant hired an agent or cooper Applicant) to complete the application proc *		Select yes if wanting t	
۲	Project Description	Are there additional property owners or oth appplication?	ner contacts you would like to add to the	add contractor, attorn other property owner	
۲	Resource and Activity Type	*	Q *	etc.	_
۲	Upload of Proposed Site Plans				
ø	Fees	NEXT SECTION Project Location			

💫 MI.gov Home Home About Contact DEQ ? MiWaters Last saved a few seconds ago EXIT FORM Internal Testing of JPA Newest Version 💿 Calculated Fee Ø SAVE PROGRESS to Home Computed at Payment Submission HNM-3YF9-9DFC6 Revision 1 Form Version 1.9 Processing Info Additional Contact Information CLEAR SECTION Instructions **Contact Information** DUPLICATE 1 Additional Contact This dropdown will have all Information Contact Role(s) contacts associated with \mathbf{v} **Project Location** the existing site **Contact Information** Background Information Contact Auto-fill Last Name Permit Application - First Nam Category and Public Prefix * Brian Marshall Notice Information Title Project Description Organization Name Resource and Activity Phone Type -Phone Number Туре Email marshallb6@michigan.gov Upload of Proposed Site Plans Address Line 1 -1 Address line 1 can't be blank Fees Address Line 2 () City can't be blank City -C State/Area Postal Code State can't be blank Review Postal Code can't be blank VALIDATE ADDRESS Use these two boxes Certify & Submit to add more contacts DUPLICATE ADDITIONAL CONTACT INFORMATION as needed ADD NEW ADDITIONAL CONTACT INFORMATION NEXT SECTION **Project Location**





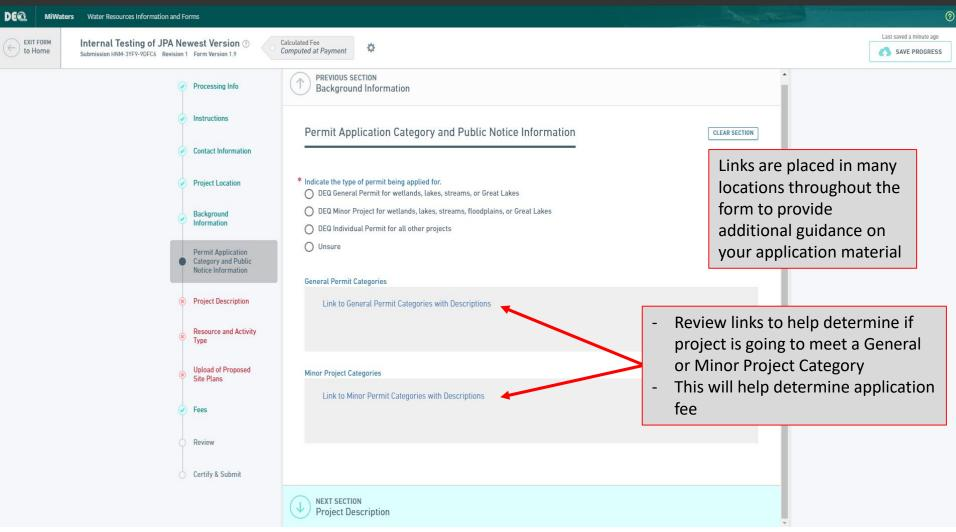
Home About Contact MI.gov Home



EGLE

DEQ	MiWate	rs Water Resources Information and Forms			
	FORM ome	Internal Testing of JPA Newest Version (Submission HNM-E066-Z795X Revision 1 Form Version 1.14	Calculated Fee Computed at Payment	۵	Last saved 4 hours ago
		Ø	Processing Info	Background Information	CLEAR SECTION
		Ø	Instructions	Has the DEQ and/or United States Army Corps of Engineers (USACE) conducted a pre-application meeting/inspection for this project?	
		۲	Contact Information	pre-approaction meeting/inspection for this project:	If questions are answered "yes", it
		۲	Project Location	Has the DEQ completed a Wetland Identification Program (WIP) assessment for this site?	may generate additional questions
		•	Background Information	• •	add information to
		۲	Permit Application Category and Public Notice Information	Environmental Areas are coastal wetlands on the shorelines of the Great Lakes. Enter this number only if a designated Environmental Area is in the proposed project area. Environmental Areas are designated locations along the Great Lakes shoreline. If you don't	This is another example of
		۲	Project Description	know whether there is an environmental area within the project area, leave blank. Additional information on Environmental Areas can be found by clicking the following link:	Conditional or Smart Logic
		8	Resource and Activity Type	Click Here for Link	
		۲	Inland Lake Project Information		
		×	Stream Project Information	Environmental Area Number (if known):	
		۲	Inland Lakes, Great Lakes and Stream 1 Impacts	Has the United States Army Corps of Engineers (USACE) completed either an approved or preliminary jurisdictional determination for this site?	
		۲	Floodplain	Were any regulated activities previously completed on this site under a DEQ and/or	
		۲	Upload of Proposed Site Plans	USACE permit?	
		ø	Fees	Have any activities commenced on this project?	
			Review	Is this an after-the-fact application?	
			Certify & Submit	•	
				Are you aware of any unresolved violations of environmental law or litigation involving the property?	
				* *	
				Is there a conservation easement or other easement, deed restriction, lease, or	

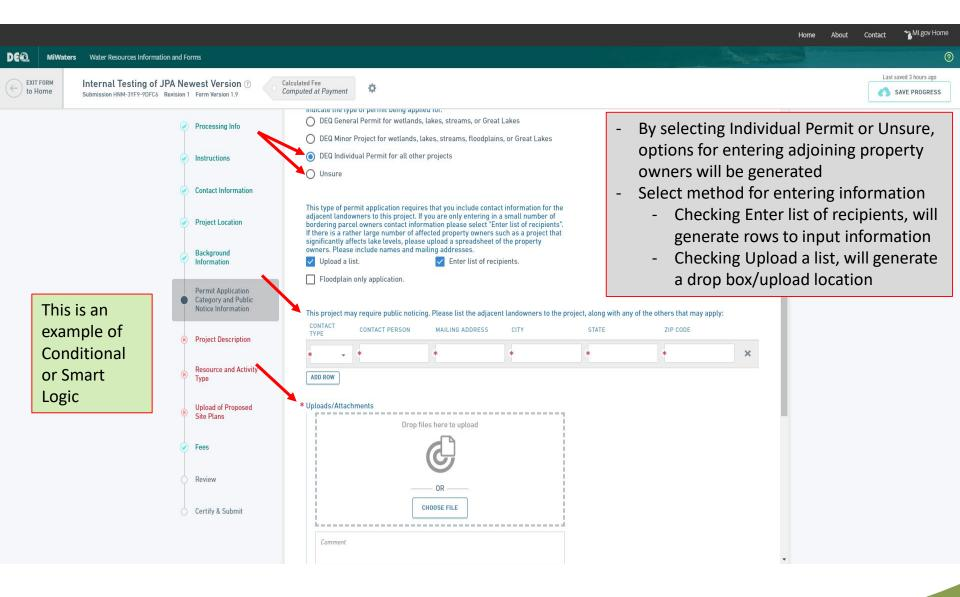
EGLE





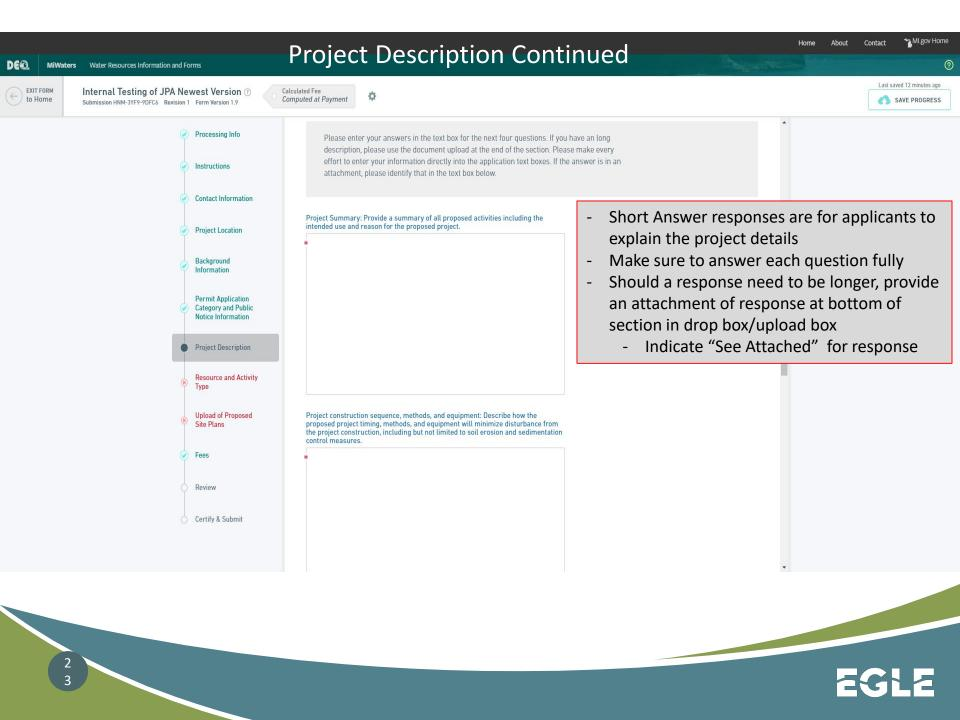
MI.gov Home Home About Contact DE ? MiWaters Water Resources Information and Forms Last saved 28 minutes ago EXIT FORM Internal Testing of JPA Newest Version (?) **Calculated** Fee ÷. Computed at Payment to Home SAVE PROGRESS Submission HNM-3YF9-9DFC6 Revision 1 Form Version 1.9 Permit Application Category and Public Notice Information CLEAR SECTION By selecting General Permit or Minor Project, a list of Permit Categories will be generated Indicate the type of permit being applied for. DEQ General Permit for wetlands, lakes, streams, or Great Lakes Contact Information O DEQ Minor Project for wetlands, lakes, streams, floodplains, or Great Lakes O DEQ Individual Permit for all other projects **Project Location** O Unsure Background Information **General Permit Categories** Link to General Permit Categories with Descriptions hit Application Per Category and Public 0 This is an Notice Information example of Project Descr tion Conditional Minor Project Categories Resource and Activi or Smart Туре Link to Minor Permit Categories with Descriptions Logic Upload of Proposed Site Plans If you are applying for a general permit or minor project permit, which project Fees type(s) is being proposed? 34. Reshaping Existing Drainage 33. Replacement of Existing Seawalls Ditches Review DS MP Dredging or Filling less DS MP Erosion protection than 300 cyd measures less than 300 cyd and Certify & Submit 10;000 sft DS MP Minor Repairs and FP MP Boardwalk Alterations FP MP Clear span bridge FP MP Culvert

0



MI.gov Home Home About Contact DEQ MiWaters Water Resources Information and Forms \bigcirc Last saved 2 minutes ago EXIT FORM Internal Testing of JPA Newest Version (?) Calculated Fee ÷Ö:) to Home Computed at Payment SAVE PROGRESS Submission HNM-3YF9-9DFC6 Revision 1 Form Version 1.9 **Project Description** CLEAR SECTION Processing Info Instructions For both sections, be sure to select all that Project Use: (select all that apply - Private, Commercial, Public/Government/Tribal, Receiving Federal/State Transportation Funds, Non-profit, or Other) apply Contact Information Private Commercial If "Other" is selected, a question will pop _ Public/Government/Tribal Receiving Federal/State Funds Project Location up requiring a description Non-profit 🗌 Other 🗲 Most applicants will be selecting "Private" for Background Information * Project Type (select all that apply): "Use" and "Private Residence" for "Type" Agriculture Airport Permit Application Development-Development-**Category and Public** Condominium/Subdivision-Commercial/Industrial Notice Information Residential Drain - County Drain - Private Project Description Drawdown - Lake Drawdown - Wetland Golf course Forestry Resource and Activity Туре Landfill Marina/Mooring Facility Marine Railway Mining - Mineral Upload of Proposed Site Plans Mining - Sand and Gravel Private Residence Voluntary Wetland Restoration Transportation Fees Program Septic System Surveying or Scientific Measuring Device Review Utility - Electrical, fiber optic, other Utility - Oil and gas pipelines Certify & Submit Utility - Sewer/water line Other < Please enter your answers in the text box for the next four questions. If you have an long

EGLE



Home About Contact 🐾 MI.gov Home

?

Last saved a minute ago

SAVE PROGRESS



EXIT FORM to Home Internal Testing of JPA Newest Version ⑦ Submission HNM-3YF9-9DFC6 Revision 1 Form Version 1.9

Calculated Fee Computed at Payment

Ø

Processing Info

Instructions

Contact Information

Project Location

Background

Information

Permit Application

Category and Public

Notice Information

Project Description

Resource and Activity

Upload of Proposed

Site Plans

Туре

Fees

Review

Certify & Submit

Important! Answer all questions completely. Properly identifying your project in this section generates the proper application sections. Incomplete applications will require corrections before they can be fully processed.

SELECT THE ACTIVITIES from the list below that are proposed in your project (check ALL that apply). If you don't see your project type listed, select "Other Project Type". These activities listed require additional information to be gathered later in the application.

Utility Crossings

Other Project Type

Channel or Canal

than 5 acres in size)

Inland Lake (open water greater

Pond (open water less than 5 acres in size)

 Bridges
 Buoys

 Boat Well
 Boat Ramp

 Boat Hoist
 Culverts

 Dock/Pier/Mooring
 Drawdown

 Fences
 Intake or Outfall Structures

 Marina Construction, Expansion & Reconfiguration
 Shore Protection such as Seawalls, RipRap, and Bioengineering

 Stream, River or Drain Construction Relocation and Enclosure Activities
 Wetland Restoration

* The Proposed Project will involve the following resources (check ALL that apply).
 Wetland
 Proposed Wetland Mitigation

Proposed Stream Mitigation

Great Lake

Stream or River

100-year Floodplain

High Risk Erosion Area

Dam

Environmental Area

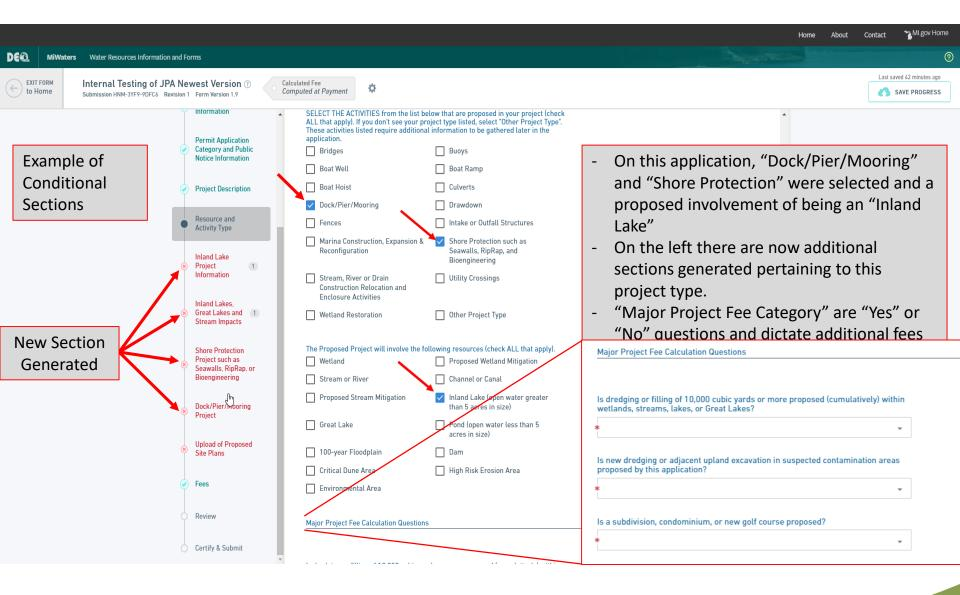
Critical Dune Area

BE SURE TO SELECT ALL THAT APPLY

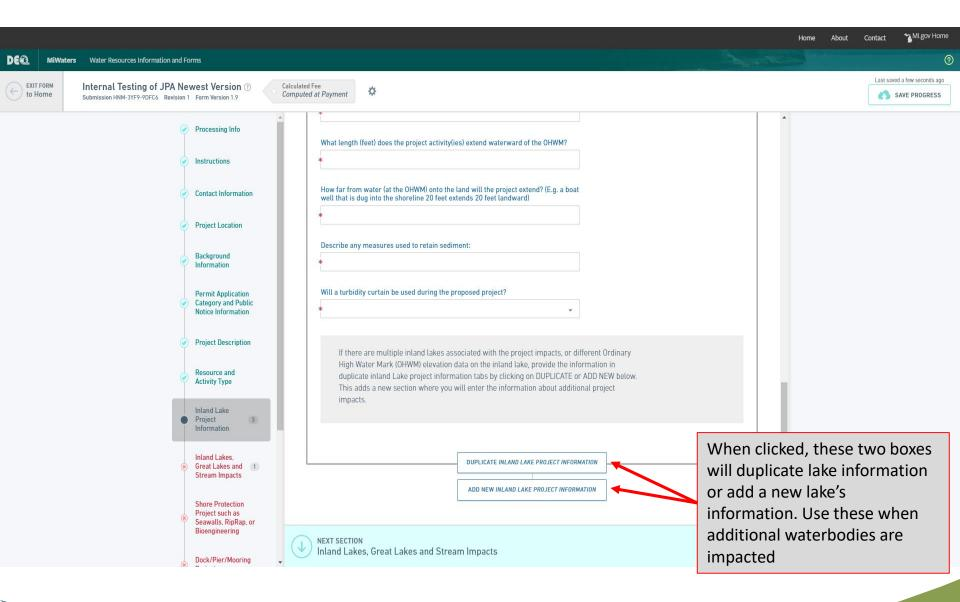
- Each activity selected will populate a section of relevant questions
- Each project involvement selected may populate additional sections to complete

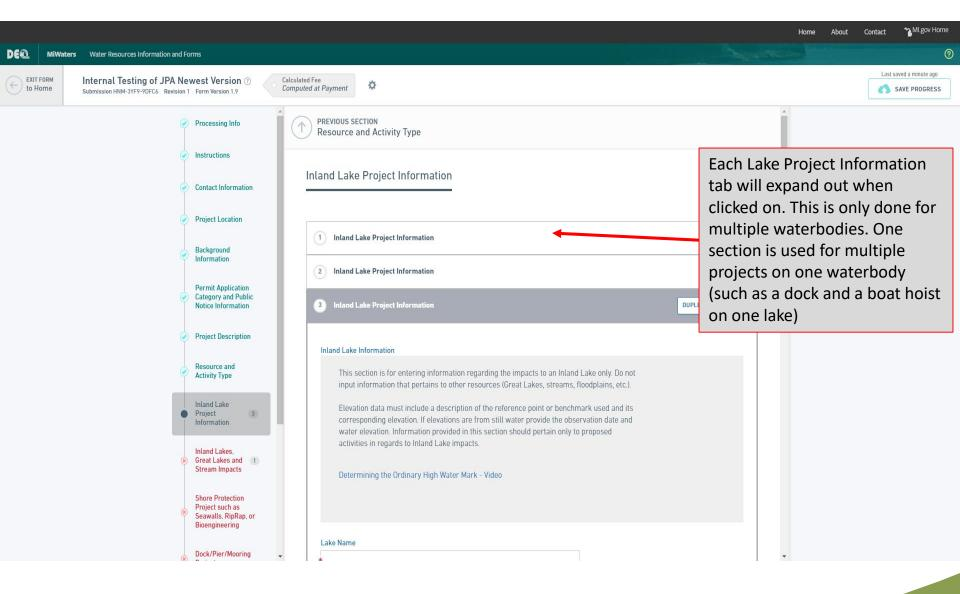
 Answering these multi-select questions completely will determine if you get all the appropriate questions included in the application

 Failing to answer these completely will likely result in an incomplete application



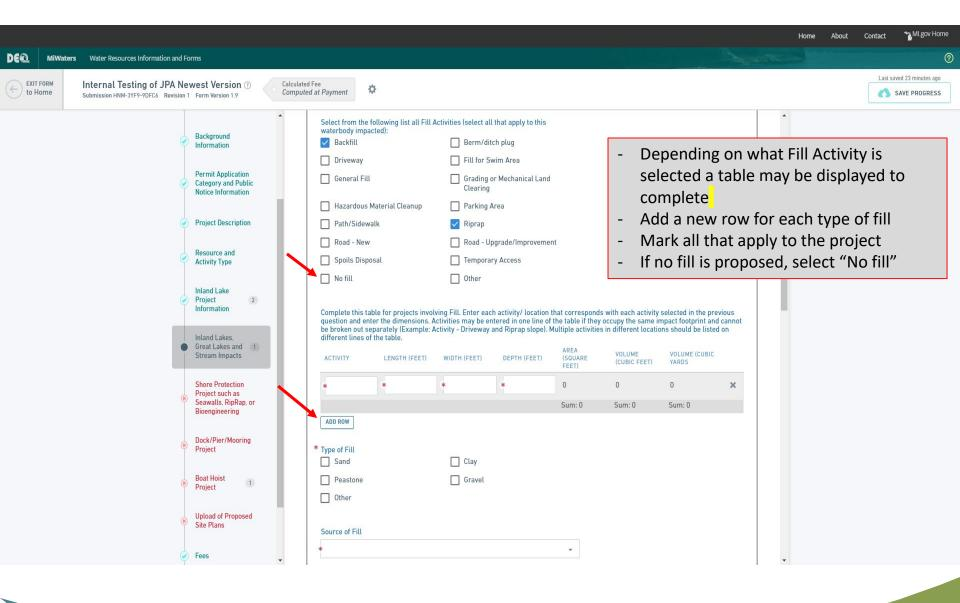
MI.gov Home About Contact Home DE MiWaters Water Resources Information and Forms 3 Last saved 3 minutes ago EXIT FORM Internal Testing of JPA Newest Version (?) Calculated Fee ☆ Computed at Payment to Home SAVE PROGRESS Submission HNM-3YF9-9DFC6 Revision 1 Form Version 1.9 Category and Public Notice Information DUPLICATE 1 **Project Description** Inland Lake Information Resource and This section is for entering information regarding the impacts to an Inland Lake only. Do not Activity Type input information that pertains to other resources (Great Lakes, streams, floodplains, etc.). Inland Lake Elevation data must include a description of the reference point or benchmark used and its Project corresponding elevation. If elevations are from still water provide the observation date and Information water elevation. Information provided in this section should pertain only to proposed Reference video to help determine the activities in regards to Inland Lake impacts. Inland Lakes. Great Lakes and 1 Ordinary High Water Mark for the project Stream Impacts Determining the Ordinary High Water Mark - Video Shore Protection Project such as Seawalls, RipRap, or Bioengineering Lake Name Dock/Pier/Mooring Project If using a reference point/benchmark select * Water elevation reference* (show elevation on plans with description): **Boat Hoist** "Other" 1 Project O NGVD 29 - Describe what benchmark/reference point NAVD 88 Upload of Proposed Site Plans O Other - Be sure to include on-site plans Fees Ordinary High Water Mark (OHWM) elevation (feet): Review Date of observation (M/D/Y) Certify & Submit * 🖬 mm/dd/yyyy 👻 Today

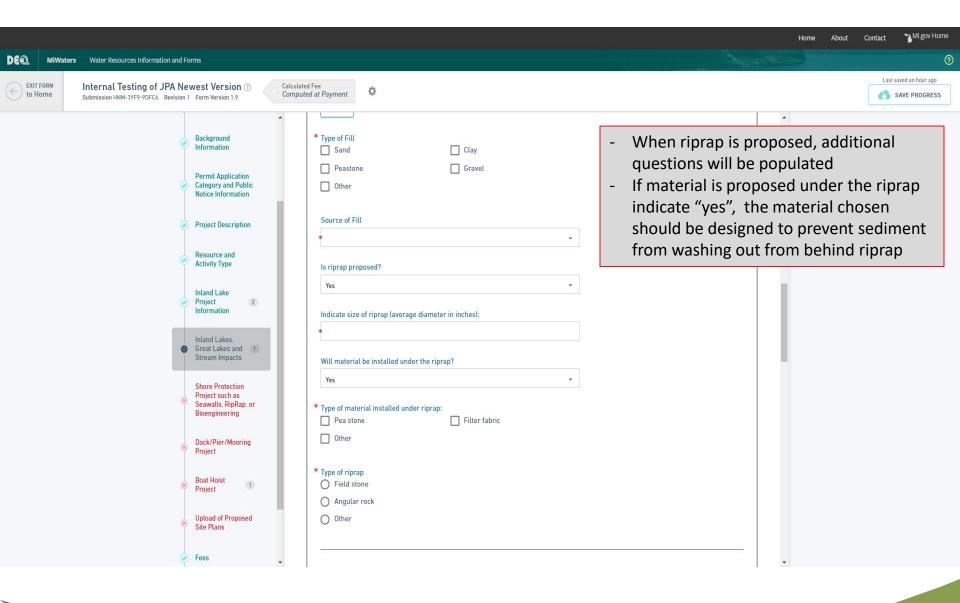




MI.gov Home Home About Contact DE MiWaters Water Resources Information and Forms ? Last saved 4 minutes ago EXIT FORM Internal Testing of JPA Newest Version (?) Calculated Fee ☆ to Home Computed at Payment SAVE PROGRESS Submission HNM-3YF9-9DFC6 Revision 1 Form Version 1.9 **Category and Public** Notice Information nland Lakes, Great Lakes and Stream Impacts DUPLICATE Project Description Resource and PLEASE READ Activity Type This section will collect information regarding Inland Lakes, Great Lakes, and Streams impacts and Inland Lake activities only. The initial questions are related to which waterbody the impacts pertain to. When Project 2 there are multiple waterbodies (e.g., some impacts are on an inland lake and some impacts are on Information a stream), then fill out a DUPLICATE tab for each waterbody impacted. For each waterbody, questions will be asked regarding the proposed activities. Proposed Activities questions are Inland Lakes. grouped into Fill, Dredge, Structures, Other and are only for the impacts related to these groups. Great Lakes and 1 Click HERE for more information on the Inland Lakes and Streams Protection Program. Stream Impacts Only include impacts for one body of water Link to information on Inland Lakes and Streams Permitting Shore Protection Use the duplicate button to add impacts for Project such as _ Seawalls, RipRap, or Bioengineering separate bodies of water (stream, lake, etc.) Temporary impacts will be removed once Dock/Pier/Mooring The following impact description applies to: (select only one at a time, duplicate this Project entire section if there are impacts to multiple waterbody types): work is completed (i.e., installing coffer dam O Great Lake to work, placing timber mats to access site) **Boat Hoist** Inland Lake 1 Project O Stream Permanent impacts will remain once work is -Upload of Proposed completed (i.e., rock riprap, seawall, Site Plans Acres of Inland lake/Great Lake affected by your project: CATEGORY ACRES backfill) Fees Permanent .01 Review Temporary .01 Sum: 0.02 Certify & Submit The following questions gather information on the specific Types of Activities your project includes that will impact INI AND LAKES

2 9

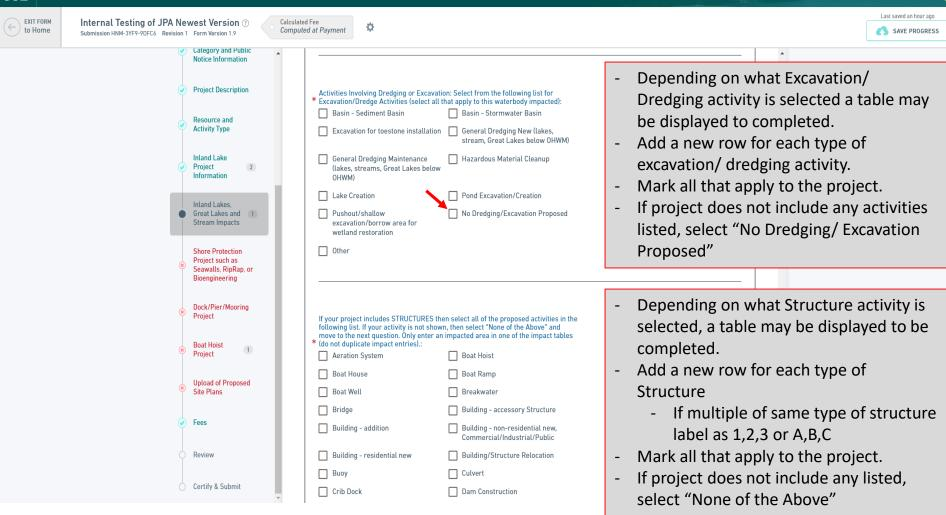






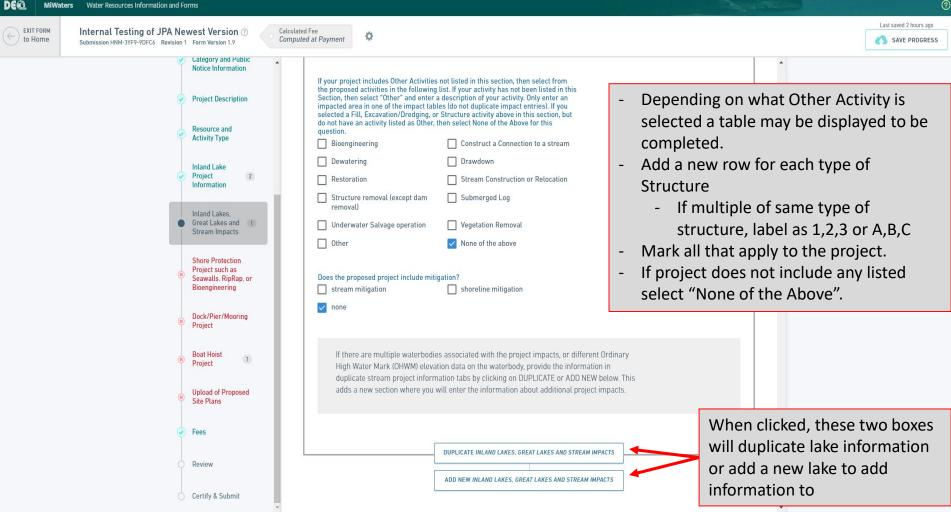
 \bigcirc

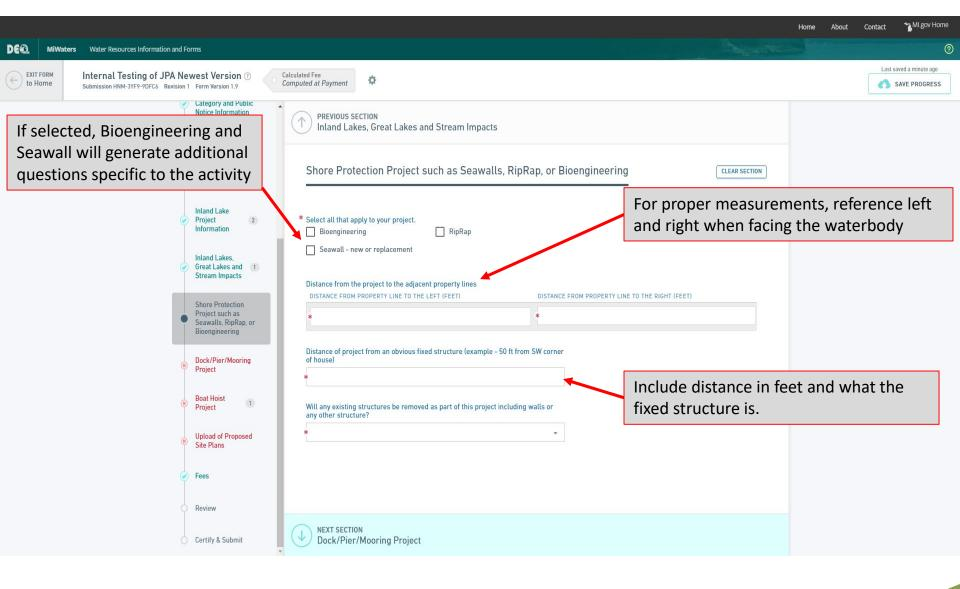




MI.gov Home Home About Contact



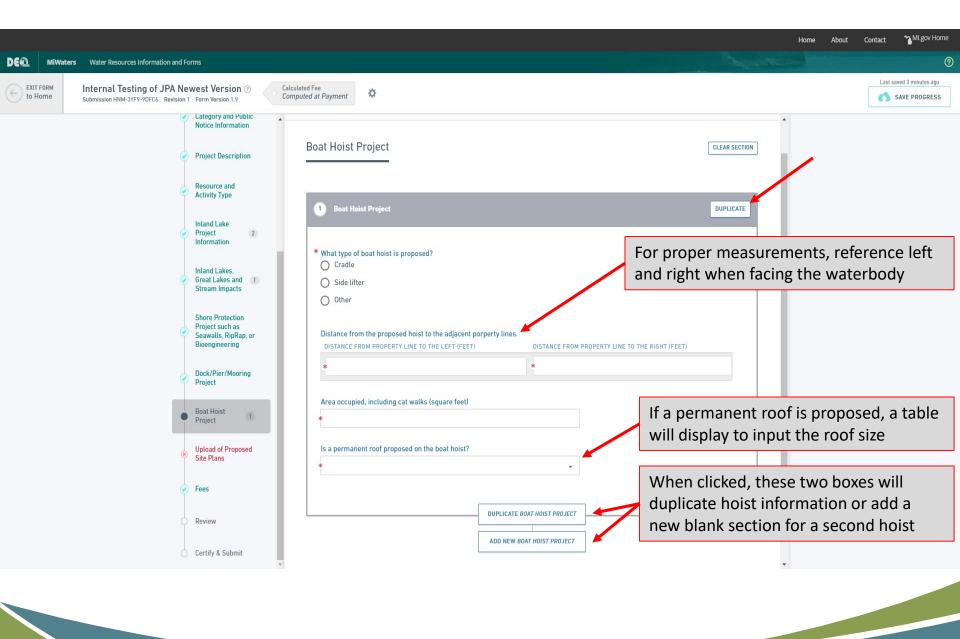


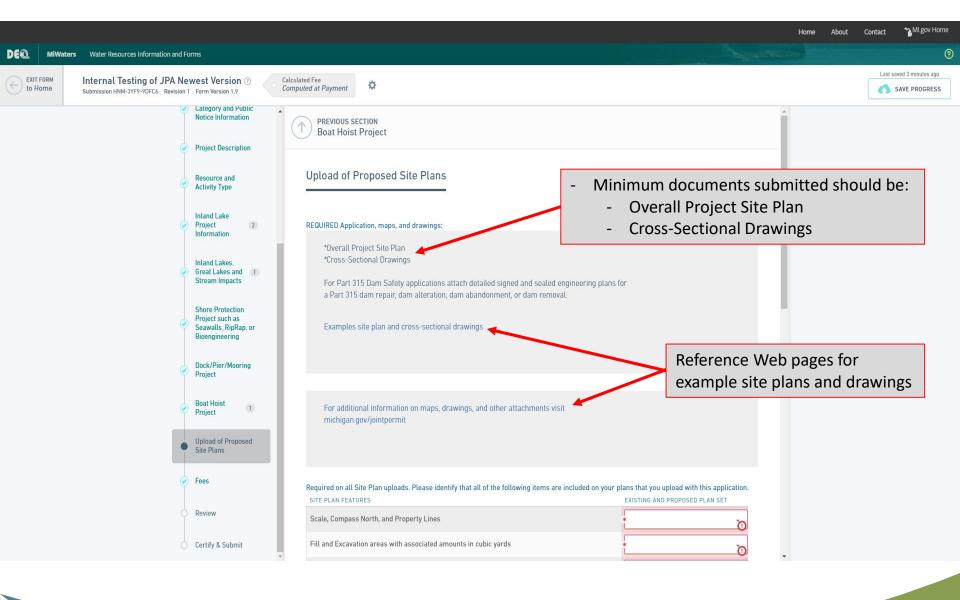


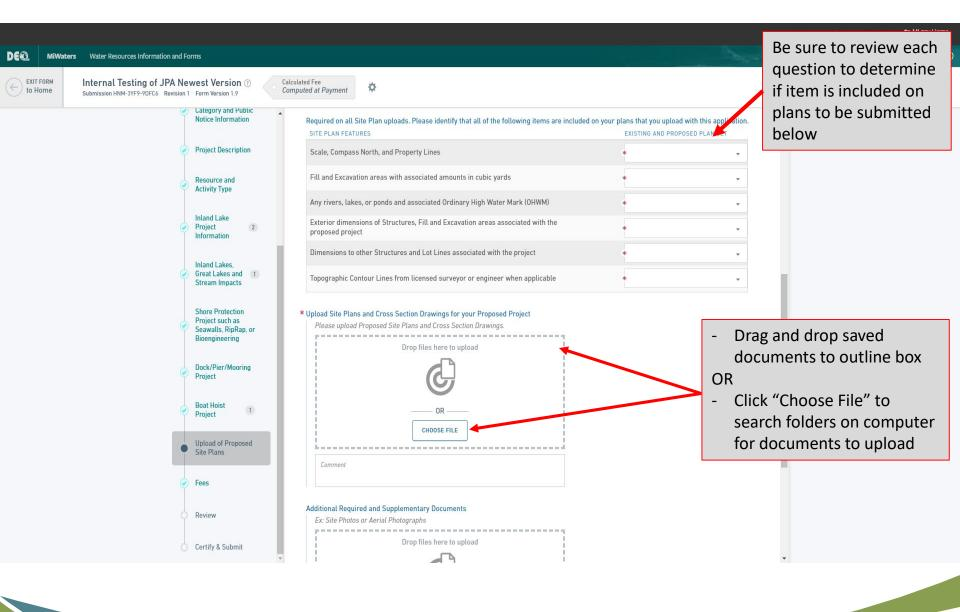
🛬 MI.gov Home Home About Contact DE MiWaters Water Resources Information and Forms 3 Last saved a minute ago Internal Testing of JPA Newest Version ③ EXIT FORM Calculated Fee \$ SAVE PROGRESS to Home Computed at Payment Submission HNM-3YF9-9DFC6 Revision 1 Form Version 1.9 . Dock/Pier/Mooring Project CLEAR SECTION Background Information For proper measurements, reference left Are new commercial docks or wharves of 300 feet or more (cumulatively) in length and right when facing the waterbody Permit Application proposed? Category and Public Notice Information * **Project Description** Please provide the dimensions of similar adjacent structures. STRUCTURE LENGTH (FEET) WIDTH (FEET) Resource and X Activity Type ADD ROW Inland Lake Project 2 Information Distance from the proposed project to the adjacent property lines. LEFT (FEET) RIGHT (LEFT) Inland Lakes. Great Lakes and 1 Stream Impacts Is the structure within the applicant's riparian interest area? Shore Protection Project such as Seawalls, RipRap, or Bioengineering Should structure be close to property Show parcel property lines on the site plan and include distances from property lines to the Dock/Pier/Mooring line, make sure to attach some form of . Project dock. (link standard plans) documentation of property line **Boat Hoist** 1 Inland Lake And Stream Permitting Project locations Upload of Proposed Site Plans Attach a copy of the property legal description, mortgage survey, or a property boundary survey report. Fees Drop files here to upload Review Certify & Submit

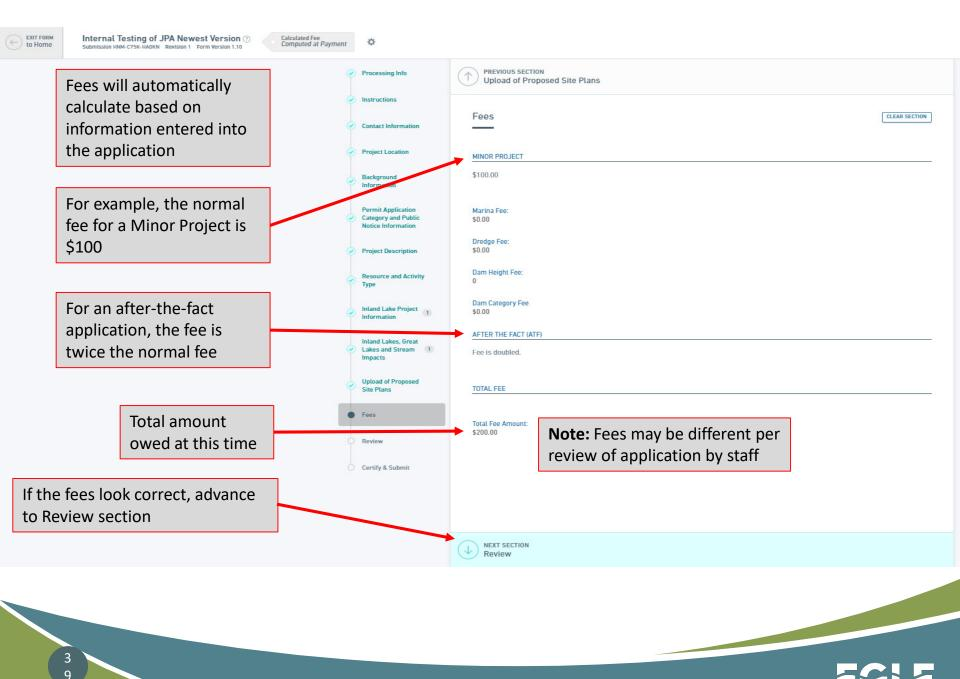
3 5

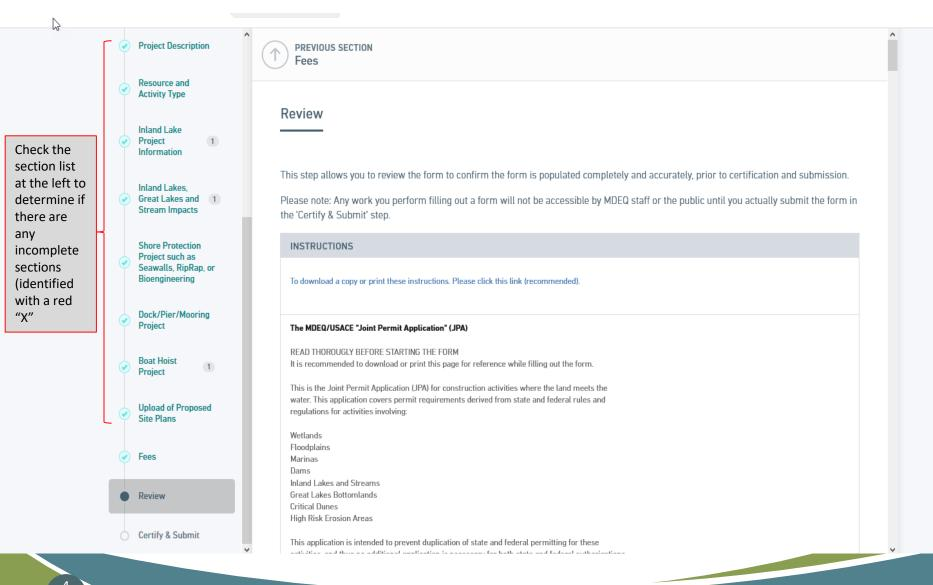
EGLE

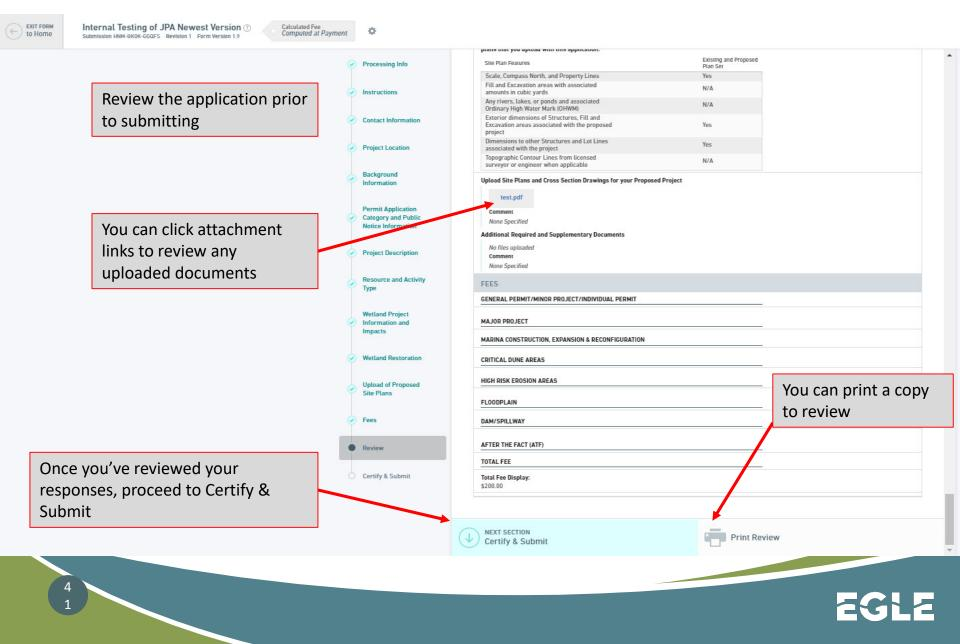


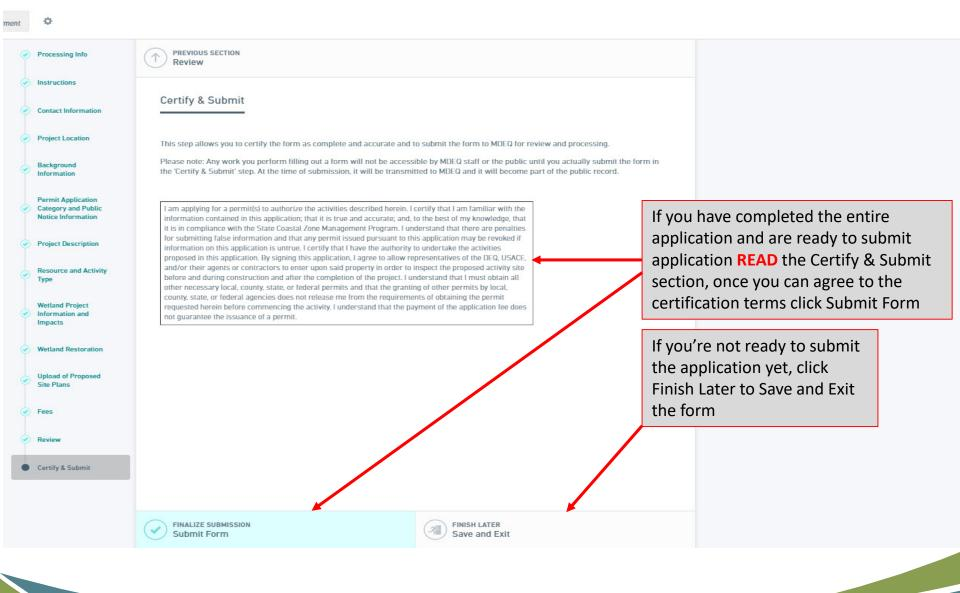


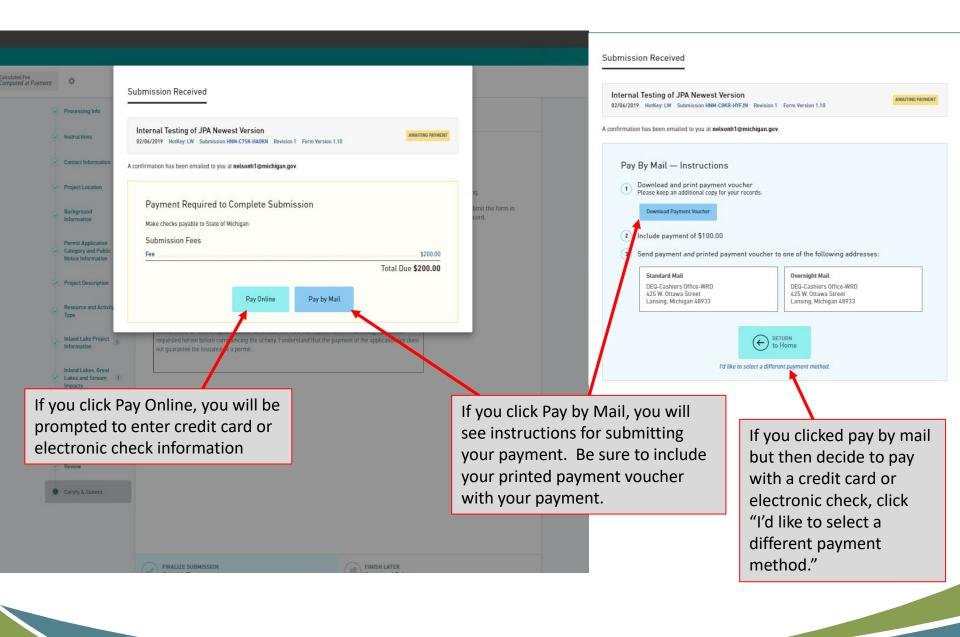












You will receive a email conformation and notice in MiWaters that your application has been received.

Contact your local district office if you have further question about the application process.





Responding to a Correction Request



Example Email Sent to Applicant

MiWaters User,

This notification is to inform you of a status change on your submission of "Internal Testing of JPA Newest Version" (submission **HNM-H1MM-1Y501**) for Testing for In Person Training. The status has been updated to status "On Hold" on 2/12/2019 3:43:00 PM.

Reason for Status Change: Your submission review has been completed and it was determined that your application could not be considered administratively complete. Your application cannot be processed further without additional and/or corrected information.

Please click the open button on the form to review the corrections necessary to make the application complete. You will then need to revise and resubmit the form.

The processor assigned to your submission is Mark Schieber.

This is an automated notification generated by the MiWaters system.

You can access MiWaters using the link below if you need to modify your application

https://miwatersqa.deq.state.mi.us/miwaters/



		Home	About	Contact	Sign Out	MI.gov Home
DE MiWaters Water Reso	rces Information and Forms QA				?	Joshua Crane
🛕 QA QA QA!!!! This is the QA (AKA UAT)	Testing environment. Do not do any real work here. Last data refresh on 1/15/19. QA QA QA!!!					:
« ł	Priority (1) Upcoming (0) As Needed (0) Draft (0) In Proce	ess (2)				
SITE						
🕨 R28 CR Testing 🚽 🗸	HIGH PRIORITY		I	NVOICES		
Home	R28 CR Testing Application HNM-1C6S-JEJES — Internal Testing of JPA Newest Version	3 INVOICES		0.00 Al due		
Dashboard	Electronic Submission Submission review has been completed and corrections have been requested. C the Open button to revise the form to address the corrections requested by the Agency and submit th	lick Open	ı	JPCOMING		
Notifications	form. If the form is not submitted, processing will be delayed. Contact J∳shua Crane at (616) 204-175 CraneJ3@michigan.gov with questions.				No items	
Details						
Contacts List						
Apps, Requests and						
Reports						
Permits						
Violations						
	MiWaters Home Contact Policies Copyright 2019	State of Michigan				

EGLE

🔶 BACI

Internal Testing of JPA Newest Version

4 8

Overview Review

	Revise
Are you sure you want to revise this form? Please note that this form will not receive further review until you have completed the submission process for this revised version of the form. If you do not submit this revised version, it will not be processed and will eventually be deleted from the system.	Statu SUT.(TED)
OK Cancel	Print
SUBMISSION REASON New	🛃 Download
SHOW MORE	E View Confirmation
	Fees \$50.00 000
The applicant needs to click Revise to be able to address the Corrections Requested. There will be a	Make Payment Download Payment Voucher
pop-up window that lets them know that they need to submit the revised version of the application for the DEQ staff member to be able to see it.	Contact Info Billing Address DEQ-Cashiers Office-WRD 425 W. Ottawa Street Lansing, Michigan 48933

			Home	About Contact Swillgov Home
DE MiWaters Water Resources In	formation and Forms		Margarita	0
	g of JPA - new version 12/18 ⑦ BZBE Revision 2 Form Version 1.5			Last saved a few seconds ago SAVE PROGRESS
SECTIONS	PREVIOUS SECTION Processing Info	^	Correction Requests 🧕	
		CLEAR SECTION	CREATED CONTACT INFORMATION > IS THE PROPERTY OWNER DIFFERENT FROM THE APPLICANT? property onwer	
	Click on the Correction To download a copy or print these instructions. Please click this link (recommended). Request to navigate to it.		CREATED PROJECT DESCRIPTION > PROJECT CONSTRUCTION SEQUENCE, METHODS, AND EQUIPMENT, DESCRIBE HOW SEQUENCE, METHODS, AND EQUIPMENT, DESCRIBE HOW SEQUENCE, AND SEQUENCE AND A SEQUENCE AND THE PROJECT CONSTRUCTION, INCLUDING BUT NOT LIMITED TO SOLIC BOSION AND SEDIMENTATION CONTROL MEASURES. Project construction sequence is incomplete	
	The MDEQ/USACE "Joint Permit Application" (JPA)		CREATED PROJECT DESCRIPTION > PROJECT ALTERNATIVES: DESCRIBE ALL OPTIONS CONSIDERED AS ALTERNATIVES TO THE PROPOSED PROJECT, AND DESCRIBE HOW WHITE TO THE TROPOSED PROJECT, AND DESCRIBE HOW WHITE TO THE TROPOSED PROJECT, AND DESCRIBE HOW TO THE RUCATIONS, MATERIALS, ETC. Project alternatives not complete	
	READ THOROUGLY BEFORE STARTING THE FORM It is recommended to print this page for reference while filling out the form. This is the Joint Permit Application (JPA) for construction activities where the land meets the water. This application covers permit requirements derived from state and federal rules and		CREATED INLAND LAKES, OREAT LAKES AND STREAM IMPACTS > PROJECTS INVOLVING FILL: this table is incomplete	
	regulations for activities involving: • Wetlands • Floodplains • Marinas • Dams • Inland Lakes and Streams • Great Lakes Bottomlands • Great Lakes Bottomlands		CREATED UPLAND OF PROPOSED SITE PLANS > UPLOAD SITE UPLANS AND CROSS SECTION DRAWINGS FOR YOUR PROPOSED PROJECT Site Plans are incomlete	
	 Critical Dunes High Risk Erosion Areas This application is intended to prevent duplication of state and federal permitting for these activities, and thus no additional application is necessary for both state and federal 	v		

EGLE

MiWaters Water Resourc	es Information and Forms	
	Sting of JPA - new version 12/18 () Individual Permit Application Fee Stor.00 Stor.00	Last saved a fee
	<form></form>	CORRECTION REQUEST enter info Add Comment Mark Complexe
5 0		EGLE

Organization Name			^	
- Phone Type Home	→ Phone Number 222-222-2222			enter info
Email markschieber@TESTgmail.com	n	Comment		Add Comment
Fax				
Address Line 1		Content		Mark Complete
1234 run street		No really I am the owner, maybe records are not updated yet.		
VALIDATE ADDRESS		Cancel		
Has the applicant hired an ager Applicant)?	t or cooperating agency (agenc	or firm assisting		
No		*		
NEXT SECTION				

		Home About Cont
MiWaters Water Resour	es Information and Forms	
	sting of JPA - new version 12/18 () Individual Permit Application Fee \$500.00	
	Organization Name Phone Type Phone Type	Correction Requests Correction Requests Construction Construe Construction Construction Construe Construction
	Project Location	v
5 2		EGLE

MiWa	ters Water Resources Informat	ion and Forms								Sparter	
FORM Home	Internal Testing of . Submission HNJ-TXYR-5BZBE	JPA - new version 12 Revision 2 Form Version 1.5	/18 ⑦ Individua \$500.00	I Permit Application Fee	¢						Last saved a few second SAVE PROGR
		Projects involving Fil ACTIVITY		WIDTH	DEPTH	AREA	VOLUME			CORRECTION REQUEST this table is incomplete	
		seawall fill	54	3	2	162	324	×	ne	ed additional info on other area of fill.	
						Sum: 162	Sum: 324			DAdd Comment	
		ADD ROW								Mark Complete	
		Type of Fill Sand 								Mark Complete	
		Clay									
		O Peastone									
		Gravel									
		Other									
		Source of Fill On-site (show or Off-site 	n plan)								
		Is riprap proposed?									
		Yes			T						
		Indicate size of ripra	p:								
		6-8 inches									
								1			

5 3

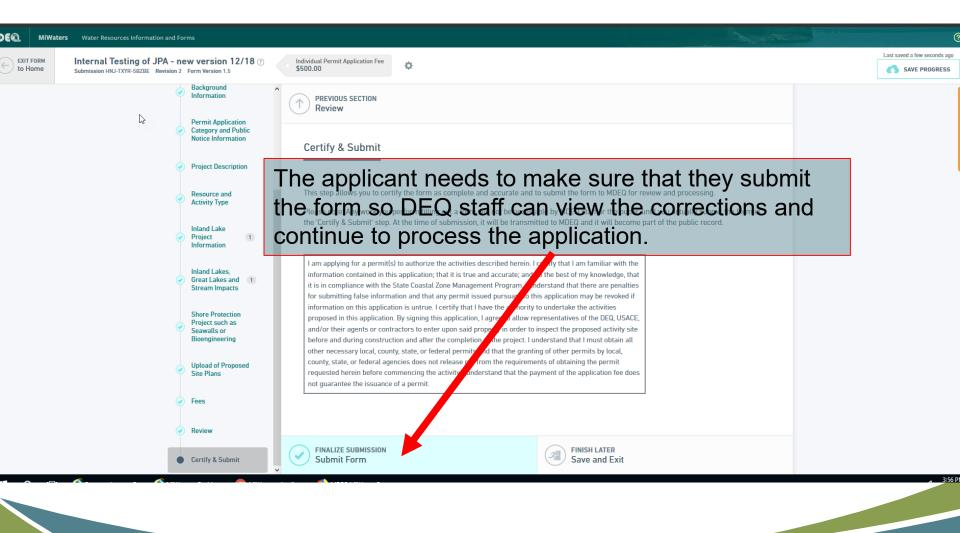
EGLE

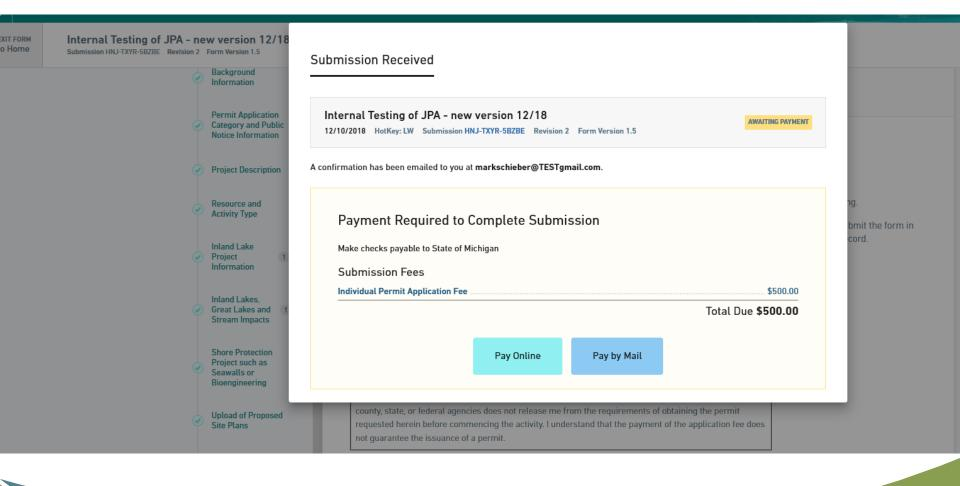
? DEQ MiWaters Water Resources Information and Forms Last saved a minute ago EXIT FORM Internal Testing of JPA - new version 12/18 🕐 Individual Permit Application Fee ¢ to Home \$500.00 SAVE PROGRESS Submission HNJ-TXYR-5BZBE Revision 2 Form Version 1.5 Correction Requests 1 Projects involving Fill: \mathbb{P} ACTIVITY LENGTH WIDTH DEPTH AREA VOLUME CREATED UPLOAD OF PROPOSED SITE PLANS > UPLOAD SITE PLANS AND CROSS SECTION DRAWINGS FOR YOUR PROPOSED PROJECT seawall fill 54 3 2 162 324 × Site Plans are incomlete 10 10 2 100 200 × end of the wall Sum: > 4 corrected correction requests Sum: 524 262 ADD ROW Type of Fill Sand 🔿 Clay O Peastone ⊖ Gravel O Other Source of Fill On-site (show on plan) Off-site Is riprap proposed? -Yes Indicate size of riprap: 6-8 inches



<u>F</u> ile <u>E</u> d	dit <u>V</u> iew Hi <u>s</u> tory <u>B</u> ook	marks <u>T</u> ools <u>H</u> elp		
и м	DEQ MiWaters Portal Syste	m × +		
\leftarrow	→ C û	🛈 🤷 https://miwatersqa	.deq.state.mi.us/nform/app/#/submissionw 🗉 翊 🚥 🔽 🛠 Search	N © =
🔁 Mi	iWaters - PROD 🏾 🎦 MiW	aters - QA 🜐 Motorpool 🖨 Wetland	ls Map Viewer 🛭 🗧 MNFI Database Search 🗖 Google Maps Area Cal 🚟 Web Soil Survey - Home 🌐 GL Oblique Imagery	»
			Home About Contact 🚡	MI.gov Home
DE	👌 MiWaters 🗤	Vater Resources Information and Forms	5	0
¢	EATTEVAM	ernal Testing of JPA Newe		r seconds ago
SECTIONS	Organization Name		↑ > 1 corrected correction request	
SNO	Phone Type Business Email meswork123@gmail	← Phone Number 5555555555	Once the applicant completes all Corrections, they will need to finalize the	
	Address Line 1 Testing Street		corrections. To finalize start by clicking the "Proceed to Review".	
	City Kalamazoo		ustal Code	
	VALIDATE ADDRESS		Corrections complete — Resubmission required	×
ſ	ls the Property Owner No	different from the Applicant?	To finalize your corrections, you must resubmit the form. Proceed through <i>Review</i> step, and follow the instructions in <i>Certify & Submit</i> to resubmit.	the
		l an agent or cooperating agency (a the application process?	gency or firm assisting PROCEED T	O REVIEW
	5 5			

<u>File Edit View History Bookmarks Tools Help</u>			— 🗆	\times
✓ MDEQ MiWaters Portal System × +				
\leftrightarrow \rightarrow C \triangle htt	ps://miwatersqa.deq. state.mi.us /nform/app/#/submissionw	90% ···· 🛛 ☆ 🔍 Search	n III\ (
🎦 MiWaters - PROD 🎦 MiWaters - QA 🛛 🖨 Motor	pool	s Area Cal 🔤 Web Soil Survey - Home	GL Oblique Imagery	×
			Home About Contact [*] MI.go	v Home
DE MiWaters Water Resources Infor	mation and Forms			0
EATTFORM	of JPA Newest Version ? 501 Revision 2 Form Version 1.17	¢	Last saved a few secon	
Review			> 1 corrected correction request	
submission.	to confirm the form is populated completely and accurately, prioring out a form will not be accessible by MDEQ staff or the public un	ntil you actually bisit takes	the applicant to v section where	
INSTRUCTIONS		they can re	eview the	
To download a copy or print these instructions	s. Please click this link (recommended).	submissio		
The MDEQ/USACE "Joint Permit Application"	' (JPA)	the revisio		
READ THOROUGLY BEFORE STARTING THE FO It is recommended to download or print this p		application	۱.	
This is the Joint Permit Application (JPA) for c	onstruction activities where the land meets the	···· ·		

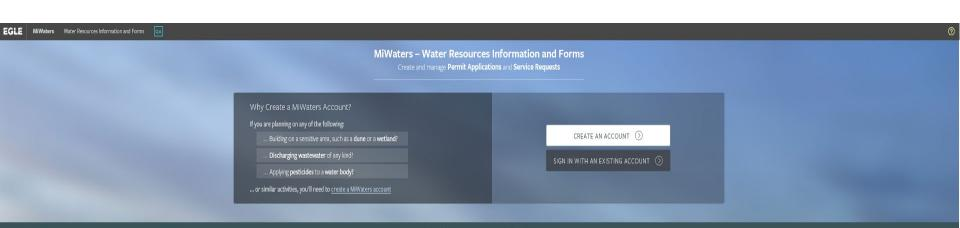




External Resources for Public Users within MiWaters

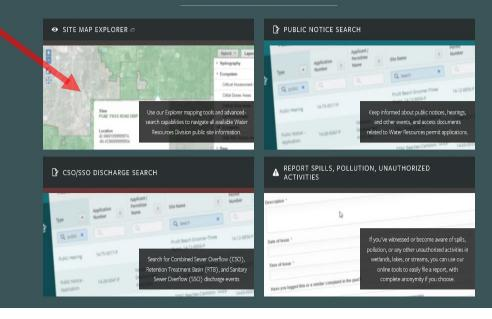






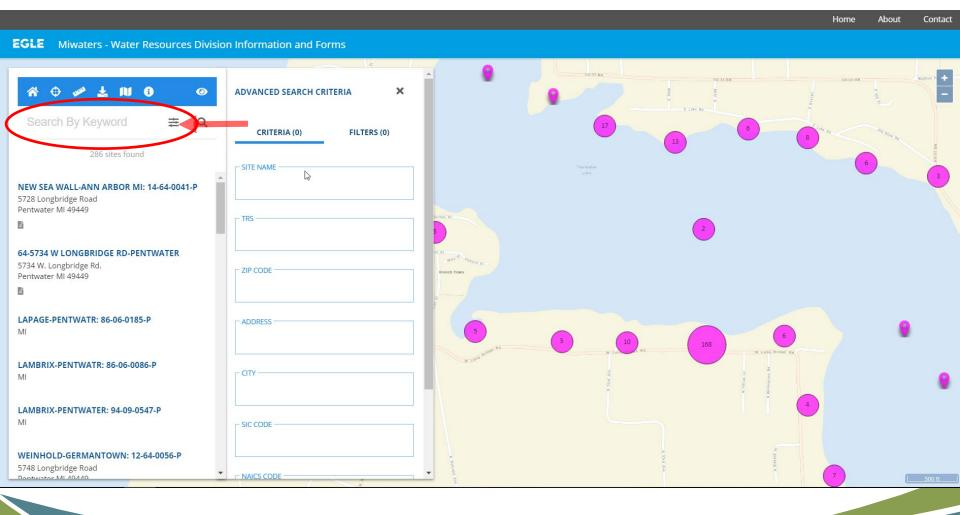
Public Information and Services

Keep informed with our online tools — no account necessary





Site Explorer



Site Explorer

		E LAT RE	11:
🛠 🕀 🖋 🛓 🔟 🕄 💿 Search By Keyword 🛛 幸 🔍	Pentwater MI 49449	PROFILE MAP DOCUMENTS	
308 sites found		ENVIRONMENTAL INTERESTS	
- 5794 W LONGBRIDGE RD-PENTWATER 94 West Longbridge Road ntwater MI 49449		RESOURCES MINOR PROJECT: WRP003940 V1.0 - EFFECTIVE 08/22/2016 TO 08/22/2021 (IN EFFECT)	
1-5944 W LONGBRIDGE RD-PENTWATER 144 West Longbridge Road entwater MI 49449	GEOPOLITICAL	EFFECTIVE 08/22/2016 EXPIRATION 08/22/2021	
I-5892 LONGBRIDGE RD-PENTWATER 192 Longbridge Rd. entwater MI 49449	BASIN Pere Marquette-White COUNTY Oceana	SOURCE SYSTEM Water Resources Information and Forms SOURCE SYSTEM ID	
HOFIELD-PENTWATER: 00-64-0012-P	HUC12 040601010605	WRP003940	
TEINER-PENTWATER: 97-09-0381-P	HUC8 04060101	SITE CONTACTS	
11	TR - 16N18W	None.	

6 2 EGI

Site Explorer

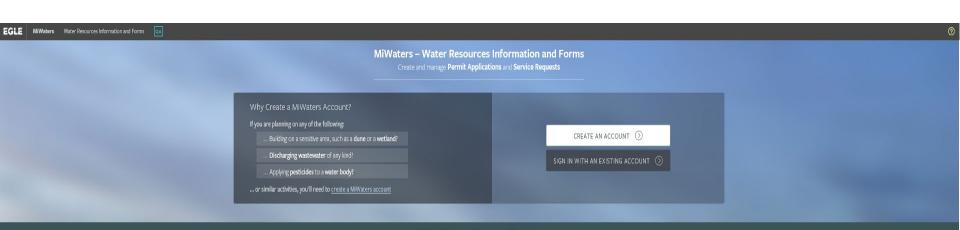
Home About Contact

EGLE Miwaters - Water Resources Division Information and Forms



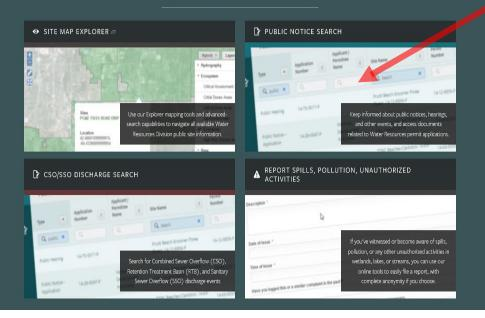






Public Information and Services

Keep informed with our online tools — no account necessary





Public Notice Searches

Filter F	Public Notices											•	Search ${\cal O}$	C	
G	Public Notice S	Sear	ch									•	•		^
	Туре	\$	Application Number	\$ Applicant / Permittee Name	\$	Site Name	÷	Permit Number 🗘	Start Date 🖨		End Date 💠	Program Area	\$		
ß	7			∇	C	γ)	Y				7			
	Public Notice - Draft Permit		HNA-KVZZ-PHJZ8	R G Barnum Auto Salvage		R G Barnum Auto Saivago		MIS310274 v4.0	6/3/2019		6/18/2019	NPDES			
	Public Notice - Application		HNN-D7PB-1022B	Colleen Liddell, Ford Environmental Quality Office		58-NAPL Area-Monroe			5/28/2019	(6/17/2019	Resources			
	Public Notice - Draft Permit		HNA-68JB-W45MN	Buck's Oil Company, Incorporated		Bucks Oil Co Inc		MIS310555 v4.0	6/3/2019		6/18/2019	NPDES			
	Public Notice - Application		HNN-E3A1-16VRP	Mares Vanderploeg, Vanderploeg Holsteins LLC		Vanderploeg Holsteins-CAFO			6/4/2019		6/24/2019	Resources			
	Public Notice - Application		HNP-90PK-WDTRA	Mr. Jeffrey Newell		25-1394 Blue Water Dr-Fenton			5/20/2019		6/9/2019	Resources			
	Public Notice - Application		HNP-X3H9-JK94B	Marquette County Road Commission		52 - CR OG (Selma Road) at tributary to Nelson Creek			5/28/2019		6/17/2019	Resources			
	Public Notice - Draft Permit		2PC-XADZ-ZS55	Haring Charter Township		Haring Twp WWTP		MI0059076 v2.0	5/21/2019		6/21/2019	NPDES			1
	Public Notice - Draft Permit		HNA-7XSB-THNWE	Emergent BioDefense Operations Lansing LLC		Emergent BioDefense Operations		MIS310228 v4.0	5/30/2019		6/14/2019	NPDES			
	Public Notice - Draft Permit		HN7-4NH4-6DFWM	Luke Keyzer, Otsego WWTP		Otsego WWTP		MI0060260 v1.0	5/28/2019		6/27/2019	NPDES			
	Public Notice - Application		HNM-DV8E-NGN4J	Travis Williams, ODC Network		70-0 Adams St-Zeeland			5/28/2019		6/17/2019	Resources			
	Public Notice - Application		HNP-MQJ7-9YHD0	Schoolcraft County Road Commission		77-Michibay Road at Dry Creek			5/28/2019		6/17/2019	Resources			
	Public Notice - Application		HNK-C29J-8020P	Joel McCormick, 1845 Whitehall, LLC		61-Corner of Maple Island and Heights Ravenna-Sullivan			5/21/2019		6/10/2019	Resources			
	Public Notice - Application		HNM-VZMW-2CARF	PLM Lake & Land Management		WB-1669-5 Budd Lake: Professional Lake Management			5/24/2019		6/13/2019	Resources			
	Public Notice - Draft Permit		HNA-CKGD-NS8N4	Jerry Garman, Port City Group		Port City Die Cast		MIS310723 v2.0	5/30/2019	(6/14/2019	NPDES			
	Dublic Alebias Acolisation		UNNU BRID 20070	Matthew Freir	Vaters Ho	ome Contact Policies Copyright 2019 State	of Mic	higan			(25)2010	Deserverse			•

Public Notice Searches

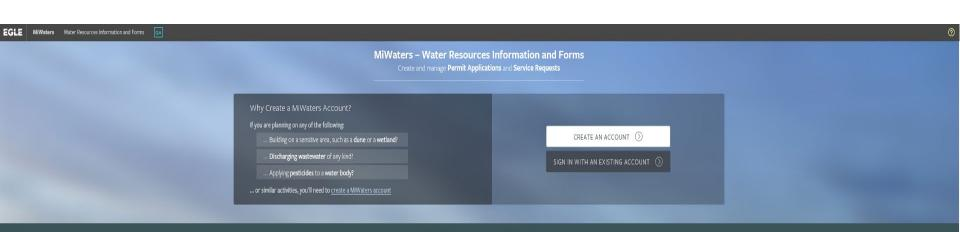
ilter	Public Notices										•	Search	CQ
•	Public Notice Search			County		ci	ite Name						
	Туре	\$	Application Number 💠	Applicant / Permittee Name	¢ Sit	- Unassigned -	*	31	ite Manie			E	
2	Y					Program Area		A	pplication Number				
	Public Notice - Draft Permit		HNA-KVZZ-PHJZ8	R G Barnum Auto Salvage	RC	(All)	Ţ						
	Public Notice - Application		HNN-D7PB-1022B	Colleen Liddell, Ford Environmental Quality Office	58	Applicant Name		Pe	ermit Number				
	Public Notice - Draft Permit		HNA-68JB-W45MN	Buck's Oil Company, Incorporated	Bu								
	Public Notice - Application		HNN-E3A1-16VRP	Mares Vanderploeg, Vanderploeg Holsteins LLC	Val	ne i prezg (re		_		-j= ·j== · · ·]	
	Public Notice - Application		HNP-90PK-WDTRA	Mr. Jeffrey Newell	25-	1394 Blue Water Dr-Fenton			5/20/2019	6/9/2019	Resources		View
	Public Notice - Application		HNP-X3H9-JK94B	Marquette County Road Commission	52 -	- CR OG (Selma Road) at tributary to Nelson Creek			5/28/2019	6/17/2019	Resources		View
	Public Notice - Draft Permit		2PC-XADZ-ZS55	Haring Charter Township	Har	ing Twp WWTP	MI0059076 v2.0		5/21/2019	6/21/2019	NPDES		
	Public Notice - Draft Permit		HNA-7XSB-THNWE	Emergent BioDefense Operations Lansing LLC	Eme	ergent BioDefense Operations	MIS310228 v4.0		5/30/2019	6/14/2019	NPDES		
	Public Notice - Draft Permit		HN7-4NH4-6DFWM	Luke Keyzer, Otsego WWTP	Ots	iego WWTP	MI0060260 v1.0		5/28/2019	6/27/2019	NPDES		
	Public Notice - Application		HNM-DV8E-NGN4J	Travis Williams, ODC Network	70-4	0 Adams St-Zeeland			5/28/2019	6/17/2019	Resources		
	Public Notice - Application		HNP-MQJ7-9YHD0	Schoolcraft County Road Commission	77-1	Michibay Road at Dry Creek			5/28/2019	6/17/2019	Resources		
	Public Notice - Application		HNK-C29J-8020P	Joel McCormick, 1845 Whitehall, LLC	61-	Corner of Maple Island and Heights Ravenna-Sullivan			5/21/2019	6/10/2019	Resources		
	Public Notice - Application		HNM-VZMW-2CARF	PLM Lake & Land Management	WB	-1669-5 Budd Lake: Professional Lake Management			5/24/2019	6/13/2019	Resources		
	Public Notice - Draft Permit		HNA-CKGD-N58N4	Jerry Garman, Port City Group	Por	t City Die Cast	MIS310723 v2.0		5/30/2019	6/14/2019	NPDES		
-	Bubliskiska Asslimkiss		UNIN LING AD DOCKC	Miwa	iters Home	Contact Policies Copyright 2019 State of	Michigan			2050010	D		

6 6

EGLE

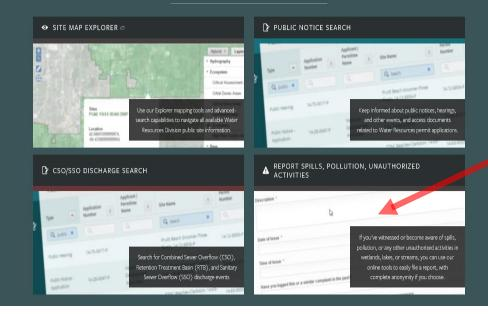
Public Notice Searches

								Home	About	Contact	Sign In	MI.gov Home
EGLE	MiWaters Water Resources Informatic	on and Forms					- Angle					(
G	Public Notice Detail < Public Notices									Carolyn	n Boersma, Sprin HNN	g Lake Township I-GAJ2-ES3YG
D	Details Documents	Add Comment										
	\											
	Notice Type:	Public Notice - Application										
	Applicant Name:	Carolyn Boersma, Spring Lake Township										
	Application Number:	HNM-GAJ2-ES3YG				<i>₽</i>						
	Permittee Name:	Carolyn Boersma, Spring Lake Township				45						
	Permit Number:											
	Site Name:	70-Van Wagoner Road-Spring Lake										
	Address:	Van Wagoner Road										
		Spring Lake, Michigan 49456										
	County:	Ottawa										
	Lat/Long:	43.09602/-86.20541										
	Program:	Resources										
	Agency Processor:	Bonnie Broadwater										
	Agency Processor Phone:	616-591-8163										
	Public Notice Start Date:	07/12/2019										
			MiWaters Home	Contact Policie	s Copyright 2019 State of Michigan							

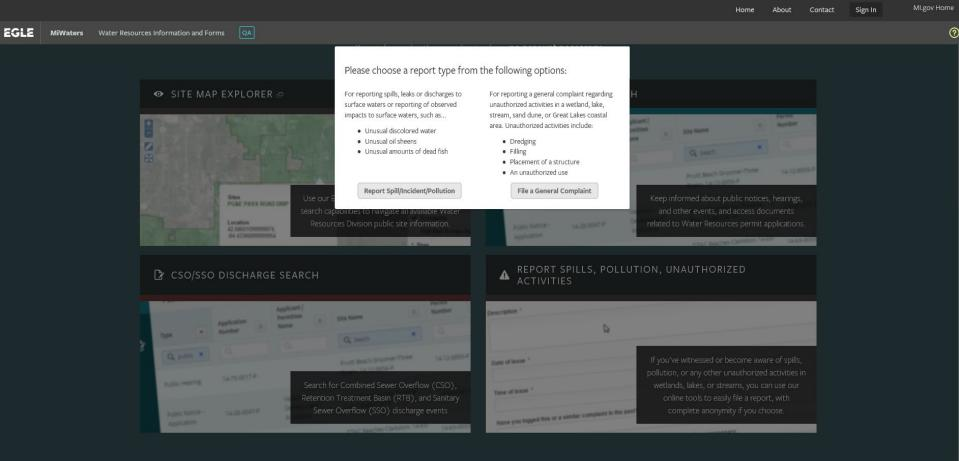
Public Information and Services

Keep informed with our online tools — no account necessary



EGLE

Reporting Spill or Complaint





Reporting Spill or Complaint

EGLE MiWaters Water Resources Information and Forms

Home About Contact MI.gov Home

Complaint VERSION 1.8

INSTRUCTIONS

This form can be used to report complaints or incidents regarding dredge and fill or other construction activities with in wetlands, lakes or streams, or releases of substances to the aquatic environment. There is no fee to file a complaint in the MiWaters system.

If you need to report an environmental emergency situation (chemical substance releases that have the potential to harm the air, water, land, or life in the community), please dial the 24 hour Pollution Emergency Alerting System (PEAS) at 1-800-292-4706. During daytime hours, you may also contact the appropriate district office directly.

The form requires minimal information regarding the incident or activity. Please provide, to the extent possible, a detailed description of the complaint or incident so it may be directed to the appropriate Department of Environmental Quality staff. There is a text box labeled "Comments" on the last page of the form please add any additional relevant information regarding the complaint or incident in the comments text box. Department of Environmental Quality staff may contact you for additional information or to follow up on your reported incident.

Each page will have instructions regarding the information requested, required fields are noted with a red asterisk *. Proceed through the form by clicking the "Next Step" button in the lower right corner of the screen. Continue to the last page and click the "Submit Form" button to file the form. Be sure to copy the file number indicated and keep for your reference should you wish to follow up on your complaint at a later date.

To begin entry of data regarding your compliant or incident click on the "Begin Form Entry" button located to the left.

Begin Form Entry

CONTACT INFORMATION

Billing Address

EGLE-Cashiers Office-WRD P.O. Box 30657 Lansing, Michigan 48909-8157

Main Address

If you have questions or need additional information regarding this form or your incident, you may contact staff assigned to the County in which the incident you are reporting is located. Staff assignments for the Water Resources Division may be found at http://michigan.gov/EGLE/0,4561,7-135-3313 72753-358420-_00.html





Reporting Spill or Complaint

				Home	About	Contact Givingov Home
EGLE MiWaters	Water Resources Information and Forms					
	Complaint ③ Submission HNQ-MQTA-YY1AV Revision 1 Form Version 1.8					Last saved 5 minutes ago SAVE PROGRESS
	Complaint / Incident Descriptio	Complaint / Incident Description	CLEAR SECTION	^		
	Owner and Contractor	Description				
	🔿 Contact 🜗					
	Other Information / Attachmen	Does the complaint relate to a one-time event, or an ongoing issue?				
	Review	Date of Issue (Most recent if reoccurring; additional occurrences may be provided in the description)				
	O Certify & Submit	mm/dd/yyyy - Today				
		Time of Issue				
		Have you logged this or a similar complaint in the past?				
		If you answered Yes to the previous question, when? Has anything changed since your last complaint? Provide additional details as necessary.				
	< >>			~		
7						
1						GLE

Michigan Department of **Environment, Great Lakes, and Energy**

800-662-9278 www.Michigan.gov/EGLE



Follow us at: Michigan.gov/EGLEConnect

Joshua Crane Water Resources Division <u>EGLE-WRD-MiWaters@Michigan.gov</u> www.Michigan.gov/jointpermit

